

Town of Valdese
Town Council Meeting
Valdese Town Hall
Community Room
102 Massel Avenue SW, Valdese
Tuesday, May 1, 2018
6:00 P.M.

- 1. Call Meeting to Order
- 2. Presentation of Valdese Lakeside Park Master Plan
- 3. Valdese Lakeside Park Proposed Budget
- 4. Valdese Lakeside Park Financing
- 5. Adjournment





Lakeside Park: Draft Master Plan for Public Comment

Public Meeting April 3, 2018



Overview

- 1. Opportunities and Constraints
- 2. Program: Key Features
- 3. Overview of Draft Master Plan
- 4. Economic Impact
- 5. Q & A





Constraints: NC Clean Water Management Trust Fund

100' Buffer:

No Recreation Activity, Except Crossings

100' - 300'

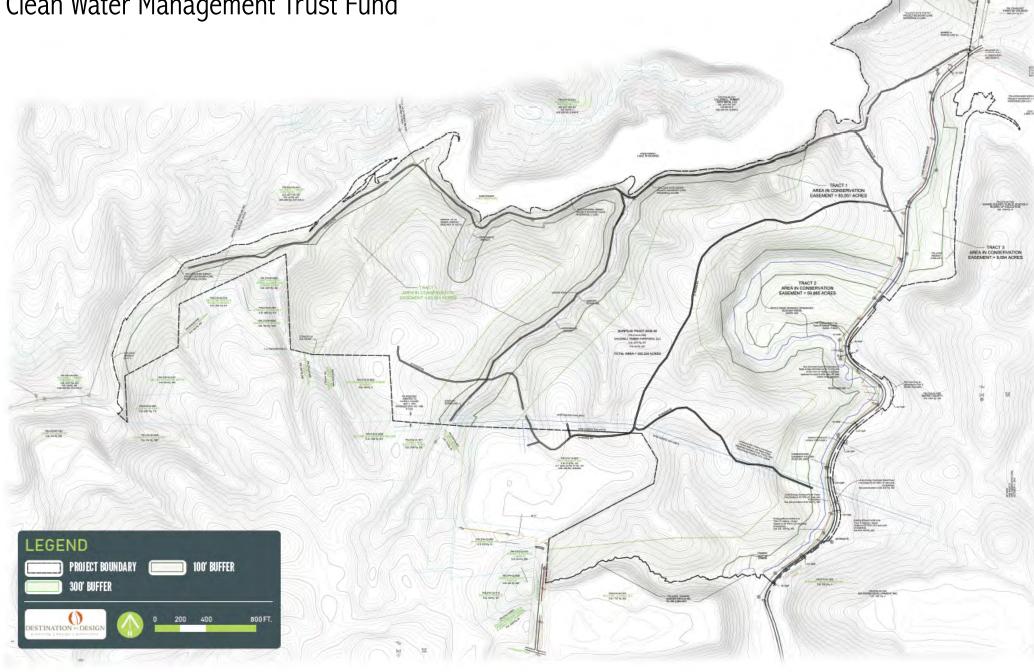
Buffer:

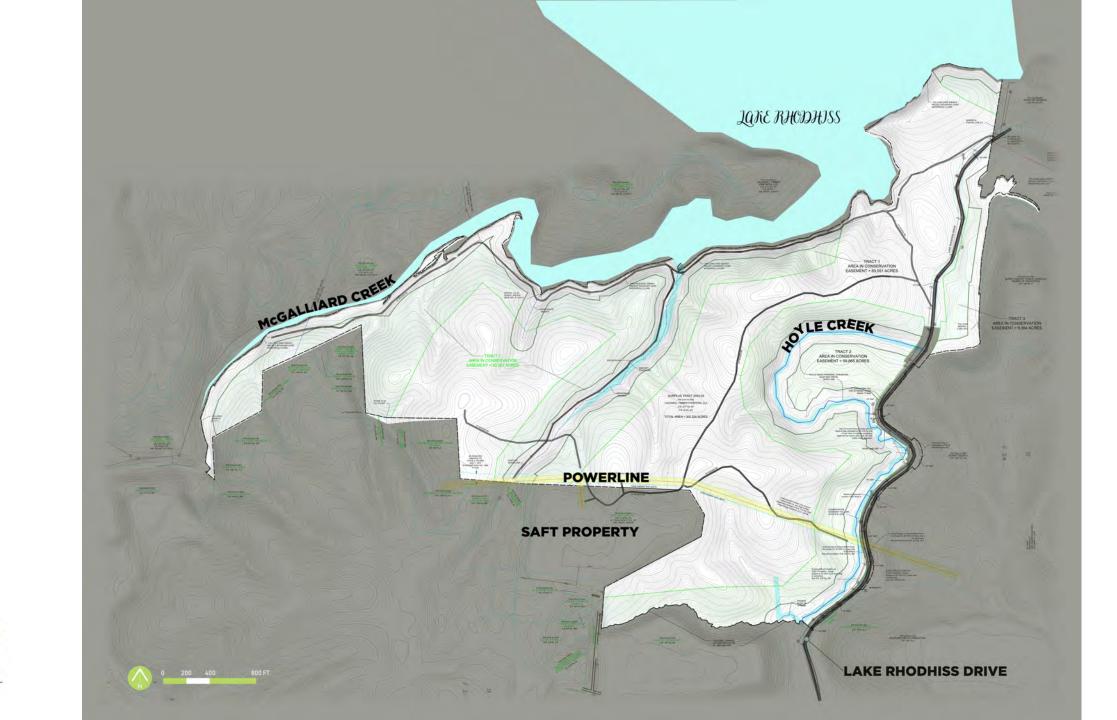
No Structures

Element Occurrences:

Undisturbed











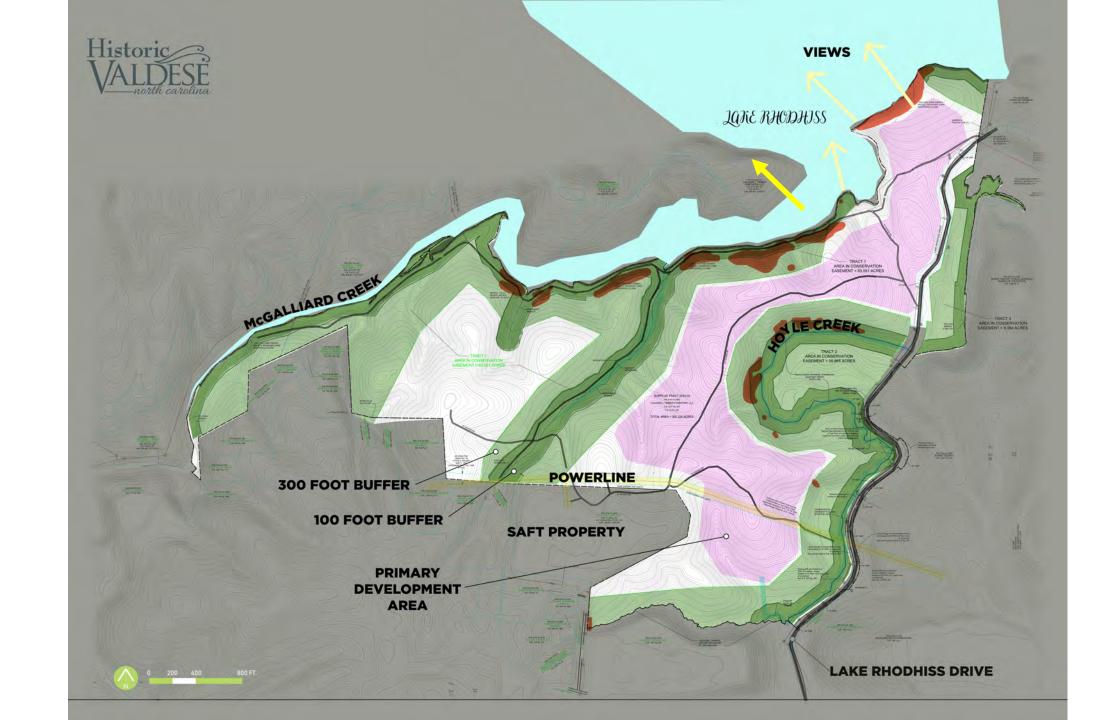














What's the Program?



Visitor Orientation and Donor Wall









Visitor Orientation & Seat Walls











Large Shelter/ Open Green




Picnic Areas







Greenway/ Leisure Trails



Lakeside Activities











Disc Golf











Bi-level, Experiential Playground















Mountain Biking









Pump Track









Outdoor Fitness







Unique Features







Disc4 of 56 olf Opportunities



Valdese, NC



Selah Ranch, Mt. Vernon



Valdese



Valdese



Stairs at Harmony Bends, Columbia, Mo



Hobbs Farm, Carrollton, Ga. By John Houck



Harmony Bends, Columbia, Mo by John Houck



Topography at 8th Target, Harmony Bends. Columbia.







1. Core





- 1. Core
- 2. Noble Knob



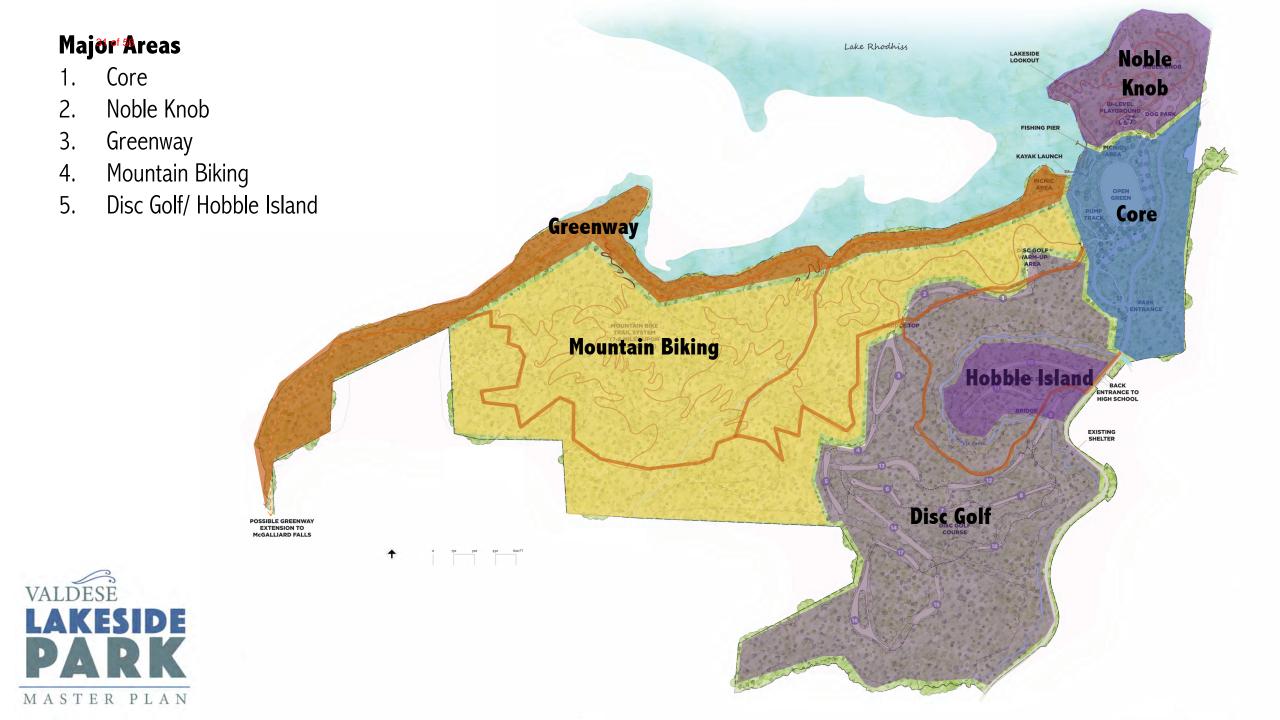


- 1. Core
- 2. Noble Knob
- 3. Greenway









- 1. Core
- 2. Noble Knob
- 3. Greenway
- 4. Mountain Biking
- 5. Disc Golf/ Hobble Island

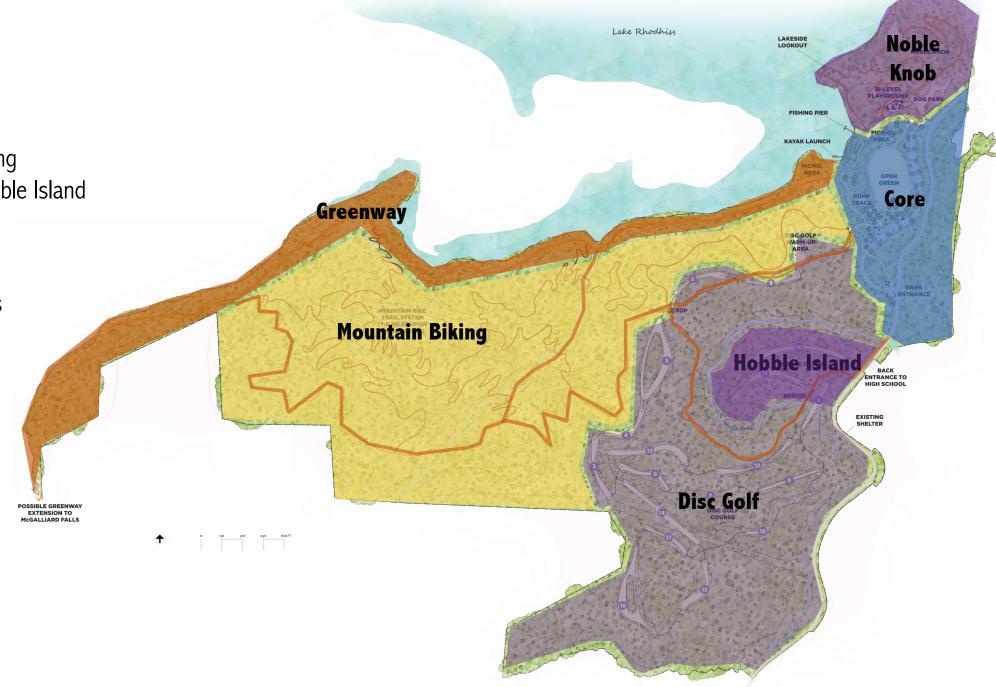
Key Facts

Greenway:

- Unpaved: 3-4 miles
- Paved: .6 miles

MTB: 6-7 miles

Disc Golf: 18 Holes





Core Area Features

- 1. Parking Spaces: 123
- 2. Visitor Orientation
- 3. Restrooms
- 4. Open Green w/ .25 mile paved walk
- 5. Large Shelter
- 6. Picnic Tables
- 7. Outdoor Exercise Stations
- 8. Total Paved Trails: .6 miles
- 9. Pump Track
- 10. Kayak Launch + Pier
- 11. Dog Park
- 12. Playground


































Noble Knob



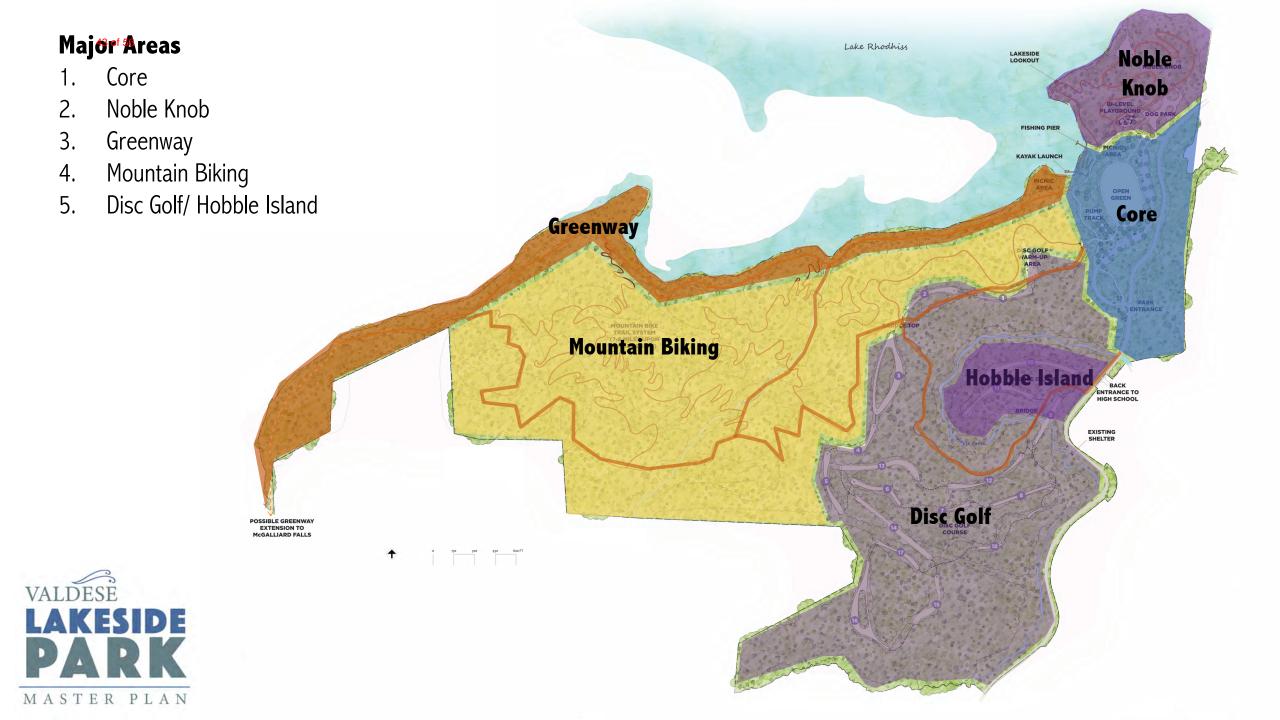












Economic Impact

Key Elements:

Good Data and Reasonable Assumptions



Economic Impact

- 1. The Market: Potential Visitors
- 2. Penetration Rate: To what extent can you attract your market
- 3. Visitor Type & Spending: Day Trip vs. Overnight
- 4. Projected Visitors X Spending = Economic Impact

Key Elements:

Good Data and Reasonable Assumptions



Market

- 2013 North Carolina Trail Use Survey: 33% of adult North Carolinians used a trail in the past 12 months
- 60 mile trade area population (2.25 million) $\times 33 = 743,334$
- 3% penetration = 22,300
- 5% penetration = 37,166



NC State Parks Visitation

	Number of Annual Visitors (Averaged over last 3 years)	Park Acreage	Key Features
Lake James State Park	545,211	3,644 acres	Boating, swimming, fishing, 13 hiking trails (25 miles), camping
South Mountain State Park	270,995	19,830 acres	Waterfall, 20 hiking trails (40+ miles), campsites, 17 mile mountain bike loop trail, fishing, 33 miles equestrian
Grandfather Mtn. State Park	89,752	3,436 acres	8 hiking trails (12 miles), camping, big views
Elk Knob State Park	39,386	3,680 acres	4 hiking trails (6 miles) big views

NC State Parks Visitation

	Number of Annual Visitors (Averaged over last 3 years)	Park Acreage	Key Features
Lake James State Park	545,211	3,644 acres	Boating, swimming, fishing, 13 hiking trails (25 miles), camping
South Mountain State Park	270,995	19,830 acres	Waterfall, 20 hiking trails (40+ miles), campsites, 17 mile mountain bike loop trail, fishing, 33 miles equestrian
Grandfather Mtn. State Park	89,752	3,436 acres	8 hiking trails (12 miles), camping, big views
Elk Knob State Park	39,386	3,680 acres	4 hiking trails (6 miles) big views

Disc Golf

- Visitation Range (typical): 13,000 20,000
- Houck Design:
 - Annual Visits: 40,000
 - Overnight: 4,000

Professional Disc Golf Association in 2015

- 52% of disc golf players have College or Post Grad Education
- 85% have some college
- 18% earned \$100,000 a year or more



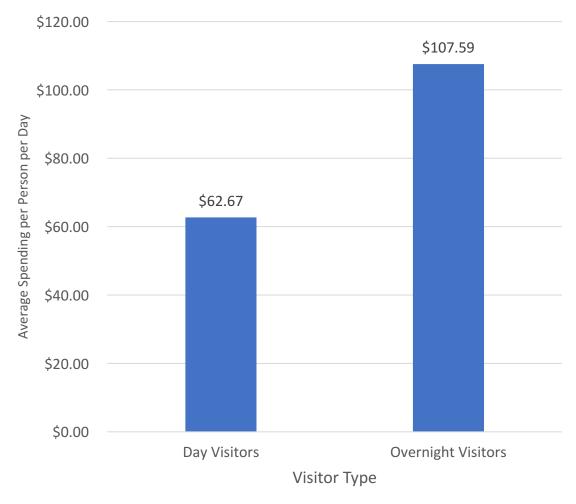


Visitor Spending and Type

- Blue Ridge National Heritage Area (BRNHA) 2013 study
- 4,500 + visitors
- Day visitors: \$62.67 per day
- Overnight visitors: \$107.59 per day
- A Virginia Creeper Trail (VCT) study found that 72% of non-local visitors were day visitors & 28% were overnight visitors

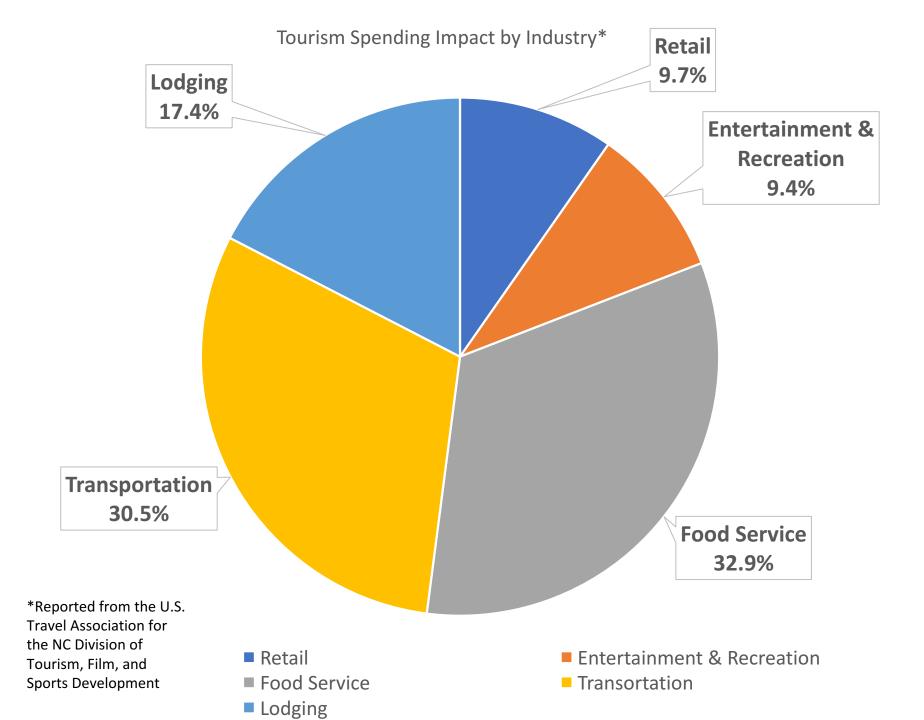


Blue Ridge National Heritage Area Visitor Spending Survey



Visitor Spending Breakdown

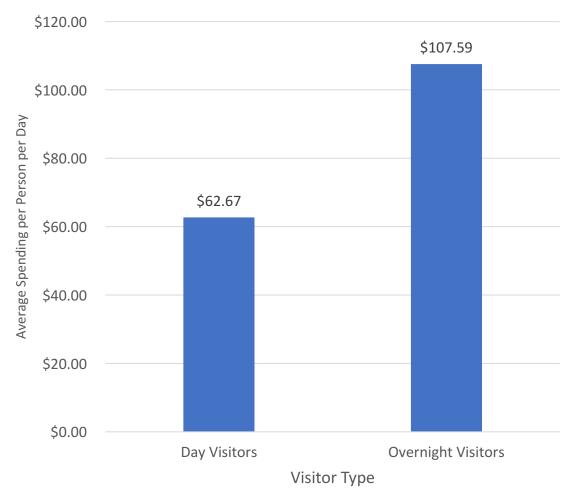




Visitor Spending and Type

- Blue Ridge National Heritage Area (BRNHA) 2013 study
- 4,500 + visitors
- Day visitors: \$62.67 per day
- Overnight visitors: \$107.59 per day
- A Virginia Creeper Trail (VCT) study found that 72% of non-local visitors were day visitors & 28% were overnight visitors
- Lakeside: \$30

Blue Ridge National Heritage Area Visitor Spending Survey



Economic Impact Assumptions and Estimate

Assumptions

- Market = 33% of 60 mile radius
- Market Total = 743,334
- Spending = \$30

3% penetration rate estimate

• 22,300 X \$30 = \$670,000 Annual Impact

5% penetration rate

• 37,166 = \$1.11 Million Annual Impact

Disc Golf

• 10,000 X \$30 = \$300,000 Annually

Blue Ridge National Heritage Area Visitor Spending Survey





Economic Impact Estimate



Other Factors:

- Health Benefits
- Quality of Life
- Job Retention/ Attraction







Lakeside Park: Draft Master Plan for Public Comment

Public Meeting April 3, 2018







MASTER PLAN				l design l		
Preliminary Estimate of Probable Constru		KESIL)E PA	ARK, VALI)ES	SE.
UPDATED: AF	'RIL 25, 2018					
Prep Costs		1.0			Φ.	E 4 E 00 00
Site Prep: Clearing, Grubbing, Erosion Control		LS			\$	54,500.00
Grading		LS			\$	190,000.00
Staking	400	LS		0,400	\$	15,000.00
Utility Install	600	LF		26.00		15,600.00
Topo Survey					\$	18,000.00
Park Infrastructure						
New Roads	23256	SF	\$	5.00	\$	116,280.00
Parking Lots	45471	SF	\$	5.00	\$	227,355.00
Parking Walkways	5562	SF	\$	5.00	\$	27,810.00
Parking Lighting	10	EA	\$	4,800.00	\$	48,000.00
Pavement Marking & Wheel Stops		LS			\$	62,000.00
Parking Lot Stormwater Infrastructure		LS			\$	15,000.00
Restroom Building		LS			\$	150,000.00
Picnic Areas	3	EA	\$	4,000.00	\$	12,000.00
Pavilion - large	1	EA	\$	85,000.00	\$	85,000.00
Fishing Pier (by others: NC Wildlife)		LS				
Kayak Launch (by others: NC Wildlife)		LS				
Viewing platform		LS			\$	75,000.00
Pump Track	1	EA	\$	15,000.00	\$	15,000.00
Awards ceremony plaza (remove pedestrian bridge) - donor wall/ entrance plaza		LS			\$	50,000.00
Directional Signage & Regulatory Signage	20	EA	\$	800.00	\$	16,000.00
Kiosks (with custom map design)	2	EA	\$	6,000.00	\$	12,000.00
New Entrance Feature (Sign and Walls)		LS		·	\$	26,620.00
Landscaping (materials and installation)		LS			\$	96,000.00
Playground		LS			\$	60,000.00
Dog Park (including fencing)		LS			\$	18,000.00
Pedestrian Bridges (Non ADA)	1	EA	\$	125,000.00	\$	125,000.00
Multi-Use Trails		, .	Ψ	120,000.00	_	120,000.00
Paved Trail	5735	LF	\$	70.00	\$	401,450.00
Unpaved Multi-Use Trail	7343	LF	\$	35.00	\$	257,005.00
Stormwater Infrastructure	7010		Ψ	33.00	\$	30,000.00
Mountain Biking Trail System					Ψ	30,000.00
Single Track Trails	36960	LF	\$	5.00	\$	184,800.00
Disc Golf Course	30700	LI	Ψ	3.00	ψ	104,000.00
Disc Golf Design, Construction, and Trail System		LS			\$	120,000.00
Subtotal		LJ			\$	2,523,420.00
Mobilization (3%)					\$	75,702.60
					\$ \$	176,639.40
Contingency (7%)					\$ \$	
Engineering, Permitting & Design (16%)						403,747.20
Total Estimate	15.11 5 :		61.7	0 1/ /	\$	3,179,509.20
LS= Lump Sum	LF= Linear Foot		SY=	Square Yard		
CY = Cubic Yard	SF = Square Foot					